NATIONAL REGISTER OF HISTORIC PLACES INVENTORY -- NOMINATION FORM



STATE

Rhode Island

SEE INSTRUCTIONS IN HOW TO COMPLETE NATIONAL REGISTER FORMS	5
TYPE ALL ENTRIES COMPLETE APPLICABLE SECTIONS	
	-

NAME		· · · · ·		
	Block/Cheapside		··· . · ·	
AND/OR COMMON				
DIOCATION				
STREET & NUMBER	2-26 and 40 North Ma	in Street	NOT FOR PUBLICATION	
CITY. TOWN	vidence	VICINITY OF	CONGRESSIONAL DISTR (1 St. Germa	in <u>)</u>
STATE	ode Island	CODE 44	Providence	ce 007
3 CLASSIFIC	ATION			
CATEGORY BUILDING(S) STRUCTURE SITE OBJECT	OWNERSHIP PUBLIC PRIVATE XBOTH PUBLIC ACQUISITION IN PROCESS BEING CONSIDERED	STATUS X_OCCUPIED UNOCCUPIED WORK IN PROGRESS ACCESSIBLE X_YES: RESTRICTED YES: UNRESTRICTED NO	PRES AGRICULTURE .XCOMMERCIAL EDUCATIONAL ENTERTAINMENT GOVERNMENT INDUSTRIAL MILITARY	ENT USE MUSEUM PARK PRIVATE RESIDENC RELIGIOUS SCIENTIFIC TRANSPORTATION OTHER:
OWNER OF	FPROPERTY		· · .	`
name Mu	ltiple			
STREET & NUMBER				
CITY, TOWN			STATE	· · ·
5 LOCATION	OF LEGAL DESCR	RIPTION		
COURTHOUSE, REGISTRY OF DEEDS,	erc. City Hall		•.	
STREET & NUMBER	Dorrance and Washing	gton Streets		

REPRESENTATION IN EXISTING SURVEYS

Providence

CITY, TOWN

TITLE Rhode Island Statewide Survey
DATE 1973 ___FEDERAL XXST.

1973	FEDEA	AL XXSTATECOUNTYLOCAL .
DEPOSITORY FOR SURVEY RECORDS	Rhode Island Historical Preserva	tion Commission
CITY, TOWN	Providence	STATE Rhode Island

DESCRIPTION

CON	DITION	CHECK ONE	CHECK ONE
EXCELLENT	DETERIORATED	XUNALTERED	X.ORIGINAL SITE
Ϫͼ៰៰ϼ	RUINS	ALTERED	MOVED DATE
XFAIR	UNEXPOSED		

DESCRIBE THE PRESENT AND ORIGINAL (IF KNOWN) PHYSICAL APPEARANCE

One of Providence's major commercial districts throughout the nineteenth century was an area called "Cheapside," located immediately north of the colonial market place. Today, only two buildings remain as evidence of the development of this area in the Victorian era: the Hope Block, 22-26 North Main Street, a Second Empire brick structure (1873); and the adjacent Cheapside Block, 40 North Main Street, built by the firm of Stone and Carpenter in the High Victorian Gothic style (1880).

The Hope Block is located on the west side of North Main Street with Drowne Street on the south and the Cheapside Block to the north. It is a brick and granite structure of four stories including Mansard with a five-bay facade in a two-one-two pattern. Constructed in 1873 by an architect still unknown, its composition is sufficiently general to make an attribution to any known architect of the day difficult. However, the building is one of a few survivors of the many Second Empire style commercial structures erected in Providence between 1866 and 1875.

The street level of the Hope Block retains its original cast iron decoration with more recent plate glass windows between. Four stop-fluted Corinthian pilasters delimit the ends of the building and frame the central door. The cast iron lintel is undecorated except for a line of dentilling at the cornice.

The second and third stories of the facade are constructed of a fine-grade smooth brick with granite band courses, window sills, and keystones. Doublewindow projecting pavillions flank a center bay of one window. All of the windows are two-over-two sash and rounded at the top. A granite band course immediately above the cast iron street level serves as the sill for second story windows. Both middle stories are decorated by heavy granite keystones and a narrow granite band course at the pringing of the arches for the round top windows. A horizontal granite band with the name "Hope Block" separates the second and third floors in the central section, and this wide band is carried across the projecting pavillions.

Above the third story, the brick wall facade is replaced by a slate Mansard roof with wooden trim. The two shallow side pavillions culminate in projecting units of battered form. The double windows below are here replaced by one wide window, still two-over-two sash, but with a segmental top. The roof pavillions are framed in wood and decorated by a series of rosettes and rope moldings at the corners. The central window in the Mansard has an arched form like those below and is outlined here by a wide wooden molding. At the top, an overhanging cornice is supported by modillions and decorated with inset panels along the bottom. A line of dentils separate the cornice from the slate roof.

The Drowne Street facade, along the south, is finished in a rough brick, but follows the general fenestration pattern of the main facade. Square windows illuminate the first story, while arched forms exist above. The side silhouette

See continuation sheet 1

SPECIFIC DAT	ES 1874, 1880	BUILDER/ARCH	ITECT Stone and Carp	enter
1900-	COMMUNICATIONS	INDUSTRY INVENTION	POLITICS/GOVERNMENT	OTHER (SPECIFY)
x.1800-1899	LXCOMMERCE	EXPLORATION/SETTLEMENT	PHILOSOPHY	TRANSPORTATION
1700-1799	ART	ENGINEERING	MUSIC	THEATER
1600-1699	XARCHITECTURE	EDUCATION	MILITARY .	SOCIA1/HUMANITARIAN
	AGRICULTURE	ECONOMICS	LITERATURE	SCULPTURE
1400-1499	ARCHEOLOGY-HISTORIC	CONSERVATION	LAW	SCIENCE
PREHISTORIC	ARCHEOLOGY-PREHISTORIC	COMMUNITY PLANNING	LANDSCAPE ARCHITECTURE	RELIGION
PERIOD	AF	REAS OF SIGNIFICANCE CH	ECK AND JUSTIFY BELOW	

STATEMENT OF SIGNIFICANCE

SIGNIFICANCE

The Hope Block and Cheapside Building are the only remnants of a once prosperous commercial district and two of the best extant examples of Victorian commercial architecture in Providence. From the early nineteenth century, Cheapside was the name given to the commercial district running along the west side of Main Street, north from the eighteenth century Market House to the First Baptist Meeting House. The Cheapside area was the dry goodscenter for Providence and businesses like Watson and Gladding (later 8. H. Gladding and Company) were initiated here as early as 1805. As evidenced by these two buildings, the district was still flourishing at the end of the nineteenth century.

In addition to their significance for local commercial history, the Hope Block and Cheapside are noteworthy examples of the city's popular architectural styles. Differing in quality, the two structures represent the decline of the Second Empire style, popular in Providence from 1866 to 1875, and the succeeding High Victorian Gothic, a style that held sway from 1875 into the 1890's. Similarly, the buildings present the range from the anonymous and simple Hope Block to the more nervously exciting Cheapside, a work of the prominent Stone and Carpenter office.

The Hope Block, constructed in 1873, is a rather vernacular extraction of contemporary buildings modeled on the stylistic dictates of France's Second Empire. Its high style prototype, represented in Providence by the Butler Exchange (Arthur Gilman, 1872) and the Providence City Hall (S. J. Thayer, 1875), is characterized by a highly plastic composition of projecting pavillions, series of columns, topped by a Mansard roof with cast iron cresting. With the exception of the two buildings above, Providence did not achieve a high style interpretation of the Second Empire style. The Hope Block is distinguished by projecting pavillions and a Mansard roof, its only real hallmarks of the Second Empire style. Basically, however, the extreme regularity, use of hard brick and block lettering strongly ties the building to smid-century forms.

Cheapside is a much finer example of Providence's commercial architecture. In general, the work done during the High Victorian Gothic style here was more sophisticated than the Second Empire developments. The period marked the ascendancy of two major offices---Stone and Carpenter (later Stone, Carpenter and Willson) and W. R. Walker. Providence was introduced to the High Victorian Gothic style in

ï

See continuation sheet 3

Frem No. 10 300a (Rev. 10-74)

UNITED STATES DEPARTMENT OF THE INTERIOR NATIONAL PARK SERVICE

NATIONAL REGISTER OF HISTORIC PLACES INVENTORY -- NOMINATION FORM

FOR NPS	USE	ONLY	
---------	-----	------	--

RECEIVED

DATE ENTERED

	•	
÷	•	

CONTINUATION SHEET 1	ITEM NUMBER 7	PAGE 2	

of the roof resembles a salt-box shape, being a gable, flank to the street, that is truncated at the front by the Mansard.

Although the Cheapside Block is a more sophisticated piece of architecture, its designer was sensitive to perpetuating the scale of the earlier Hope Block. Cheapside, also a four-story brick structure with granite and cast iron articulation, was a product of one of the major architectural firms of the period, Stone and Carpenter. It represents the mature High Victorian Gothic style in Providence commercial architecture.

Cheapside's designer, Alfred Stone (1834-1908), subtly organized the composition to express verticality. The ground level is divided into two large open units for shops, with the general building entrance in the section to the left. On the three upper levels, changes in fenestration enliven the facade and augment the vertical thrust of the building. On the second story, two groups of a wide window flanked by two slightly narrower windows repeat the basic two-part solidity of the ground floor. At the same time, the second story pattern provides a transition to the composition of the top two floors--pairs of narrow windows on the outside and double larger windows in the center. Thus, the composition is modeled from two equal parts to a definite central focus. Polished marble colonnettes in the centers of the third and fourth levels reinforce this development.

The cast iron work of the first story is complex and fascinating. Mimicking the adjacent Hope Block, three ground level piers are grooved in a manner to suggest fluting. Above the fluting, the piers are decorated by bands of raised rosettes and inset panels of rosettes, stylized palmette leaves, guttae and oblong pendants. Open work brackets of foliate design support a simple cast iron lintel distinguished by two long horizontal panels with raised moldings. The two outside piers serve as the bases for buttress-like elements that extend, in brick, up the edges of the facade and break through the line of the cornice.

Above the street level, the facade is vitalized by several Victorian Gothic characteristics: rough and carved granite insets, patterned brickwork, wooden panels of cut-out decoration, and colorful tiles. The windows of the second and third levels are surmounted by wooden panels with battered sides. Rough granite blocks enframe these areas. The wooden panels contain cut-out, flat, stylized foliage, which is simpler in the third level than the second. The use of pattern in brick, well illustrated by this building, includes laying bricks in a diagonal pattern, pointing corners towards the front, recessing bricks to create shadow patterns, and corbelling. A polished marble colonnette with Romanesque capital is supported on a bracket between the center windows in the upper two levels.

ŕ.

Form No. 10.300a (Rev. 10-74)

UNITED STATES DEPARTMENT OF THE INTERIOR NATIONAL PARK SERVICE

FOR NPS USE ONLY

RECEIVED

NATIONAL REGISTER OF HISTORIC PLACES INVENTORY -- NOMINATION FORM

DATE ENTERED

CONTINUATION SHEET	2	ITEM NUMBER	7	PAGE	3

The fourth story is composed of three pointed dormers over the double window groups. The central dormer contains a pointed Gothic arch over the two central windows. To either side, the double windows are capped by a heavy stone lintel and a segmental brick arch above. Colored tiles (in blue, orange and black) are used to crown the compositions: one in the center of each side dormer and a group of four in the central dormer. The roof line is emphasized by a wide stone course in which quantrefoil designs are carved. This cornice is broken by the top of the central dormer and the extensions of the buttress elements at the edges.

The exposed Amos Street elevation, on the north, shows regular fenestration and is decorated by simple brick corbelling in the cornice. UNITED STATES DEPARTMENT OF THE INTERIOR FOR NPS USE ONLY

RECEIVED

NATIONAL REGISTER OF HISTORIC PLACES INVENTORY -- NOMINATION FORM

NATIONAL PARK SERVICE

Form No. 10-300a (Rev. 10-74)

DATE ENTERED

CONTINUATION SHEET 3 ITEM NUMBER 8 PAGE 2

the Wilcox Building, 1875, designed by Edwin O. Howland. Stone and Carpenter's first exercise in this style was the flamboyant Dorrance Hotel, 1878, next to the site of the new Providence City Hall. Cheapside was the only other Victorian Gothic commercial building by the firm and the only one now extant.

Thus, from both an historical and an architectural point of view, these buildings are evidence of the commercial development in the city. Their adaptive reuse is certainly feasible and should be encouraged. Because of their key geographic location, the structures are essential to the visual fabric of the city and the historic context of economic growth.

In the twentieth century, expansion into this area by the Rhode Island School of Design has changed the land use pattern from commercial to institutional. In 1955, the Hope Block was acquired by the State of Rhode Island. During the 1974 elections, a referendum calling for, among other things, demolition of the Hope Block was defeated by the voters. Only if both buildings can be maintained and given a vital function will this evidence of Providence's past survive.

·


• •

•

•

Onorato,	ce: Akerman St Ronald. "Sto	andard Press ne, Carpente	nd Archite 5, 1957. er and Wil	ctural Develo lson: An Ana	alysis of and	vidence, 1636 Architectura
1858-1908 1973.	J." Unpublish	ed Independe	ent Study	Project, Brow	vn University	, Department o
	OGRAPHIC		•	· · · · · ·		
	REAGE OF NOMINATED		<u>than one a</u>	<u>c</u> re		
ŬΤ	M REFERENCES					
с	1,9 29,99 ZONE EASTING 1 1 RBAL BOUNDARY E				1 1 1 1 1 1 ASTING 1 1 1 1 1 1	
			,			
						•
	•.	· .				
	LIST ALL STATES	AND COUNTIES	FOR PROPERT	IES OVERLAPPING	STATE OR COUNT	Y BOUNDARIES
STA			CODE			
			CODE	COUNTY		CODE
STA	λΤΕ		CODE	COUNTY	<u> </u>	CODE
		l. Morgan, Mu			DATE	· · · · · · · · · · · · · · · · · · ·
no <u>de Isla</u>	and Historical	Preservatio	on Commiss	ion	Ма теlepho	rch 26, 1973
					TELEPHO	
CITY	ortown Provi	dence			STATE	hode Island
50 ST	ATE HISTOR	RIC PRESE	RVATIO	N OFFICER	CERTIFICA	TION
				THIS PROPERTY W		
	NATION AL		STAT	É	LOCAL X	
	NATIONAL_					6 (Public Law 89-66
	designated State Hist					
hereby	designated State Hist nominate this prope	rty for inclusion in	the National F			aluated according to
hereby criteria	designated State Hist nominate this prope and procedures set fo	rty for inclusion in orth by the Nationa	the National F			aluated according to
hereby criteria FED	designated State Hist nominate this prope and procedures set fo ERAL REPRESENTATIVE S	rty for inclusion in orth by the Nationa	the National F		that it has been ev	aluated according to
hereby criteria FED TITL	designated State Hist nominate this proper and procedures set fo ERAL REPRESENTATIVE S	rty for inclusion in orth by the Nationa	the National F			aluated according to
hereby criteria FED TITL FOR NPS tHE	designated State Hist nominate this proper and procedures set for ERAL REPRESENTATIVE S E USE ONLY REBY CERTIFY THAT	rty for inclusion in orth by the Nationa SIGNATURE THIS PROPERTY	the National F al Park Service.	egister and certify	that it has been ev	aluated according to
hereby criteria FED TITL FOR NPS THE	designated State Hist nominate this proper and procedures set for ERAL REPRESENTATIVE S E USE ONLY	rty for inclusion in orth by the Nationa SIGNATURE THIS PROPERTY	the National F al Park Service.	egister and certify	that it has been ev DATE REGISTER	aluated according to

•



Form No. 10-301a (Rev. 10-74)

UNITED STATES DEPARTMENT OF THE INTERIOR NATIONAL PARK SERVICE

NATIONAL REGISTER OF HISTORIC PLACES **PROPERTY PHOTOGRAPH FORM**

FOR NPS USE ONLY	· · · · ·
RECEIVED	
DATE ENTERED	

SEE INSTRUCTIONS IN HOW TO COMPLETE NATIONAL REGISTER FORMS TYPE ALL ENTRIES -- ENCLOSE WITH PHOTOGRAPH

1E

HISTORIC Hope Block and Cheapside

AND/OR COMMON

2 LOCATION			0		
CITY. TOWN Providence	VICINITY OF	COUNTY Providence	STATE RI	hode sland	
3 PHOTO REFERENCE					

PHOTO CREDIT Keith N, Morgan

DATE OF PHOTO

June, 1975

NEGATIVE FILED AT Rhode Island Historical Preservation Commission

IDENTIFICATION

DESCRIBE VIEW, DIRECTION, ETC. IF DISTRICT, GIVE BUILDING NAME & STREET

PHOTO NO 3

Cheapside, primarily above street level

INT: 2983-75



Form No. 10-301a (Rev. 10-74)

UNITED STATES DEPARTMENT OF THE INTERIOR NATIONAL PARK SERVICE

NATIONAL REGISTER OF HISTORIC PLACES PROPERTY PHOTOGRAPH FORM

FOR NPS USE ONLY	
RECEIVED	
DATE ENTERED	

INT: 2983-75

SEE INSTRUCTIONS IN HOW TO COMPLETE NATIONAL REGISTER FORMS TYPE ALL ENTRIES -- ENCLOSE WITH PHOTOGRAPH

1	NAME
	HISTORIC Hope Block and Cheapside
	AND/OR COMMON
2	LOCATION CITY. TOWN ProvidenceVICINITY OF COUNTY Providence STATE Rhode Island
3	PHOTO REFERENCEPHOTO CREDITKeith N. MorganNEGATIVE FILED ATRhode Island Historical Preservation Commission
4	IDENTIFICATION bescribe view. Direction. etc. if District. Give Building NAME & STREET Cheapside and Hope Block: General View looking south along North

Cheapside and Hope Block: General View looking south along North Main Street



UNITED STATES DEPARTMENT OF THE INTERIOR NATIONAL PARK SERVICE	FOR NPS USE ONLY
NATIONAL REGISTER OF HISTORIC PLACES PROPERTY PHOTOGRAPH FORM	RECEIVED
SEE INSTRUCTIONS IN HOW TO COMPLETE NATI	IONAL REGISTER FORMS
TYPE ALL ENTRIES IENCLOSE W	ITH PHOTOGRAPH
NAME	
HISTORIC Hope Block/Cheapside Historic District	
AND/OR COMMON	
LOCATION	Rhc
2 LOCATION	COUNTY Providence STATE IS
CITY. TOWN ProvidenceVICINITY OF	COUNTY STATE
B PHOTO REFERENCE	
PHOTO CREDIT Keith N. Morgan	DATE OF PHOTO March, 1975
NEGATIVE FILED AT Rhode Island Historical Preservation Co	ommission
NEGATIVE FILED AT KNODE ISLAND HISTOFICAL FLESE VALUEN CO	
IDENTIFICATION	
DESCRIBE VIEW, DIRECTION, ETC. IF DISTRICT, GIVE BUILDING NAME & STREET	PHOTO NO
	6
Detail, Cheapside Block sign	
Detail, cheappide litter bigh	



	11112	963-75
UNITED STATES DEPARTMENT OF THE INTERIOR NATIONAL PARK SERVICE	FOR NPS USE ONLY	
NATIONAL REGISTER OF HISTORIC PLACES PROPERTY PHOTOGRAPH FORM	RECEIVED	
	DATE ENTERED	
SEE INSTRUCTIONS IN HOW TO COMPLETE NATI TYPE ALL ENTRIES ENCLOSE W	IONAL REGISTER FO	RMS
1 NAME	MITHOTOGRAFH	
HISTORIC Hope Block/Cheapside Historic District		
AND/OR COMMON		
2 LOCATION		
CITY TOWN Providence	COUNTY Providence	Rhode stateIsland
3 PHOTO REFERENCE		
PHOTO CREDIT Keith N. Morgan	DATE OF PHOTO March	, 1975
NEGATIVE FILED AT Rhode Island Historical Preservation Co	ommission	
4 IDENTIFICATION		
DESCRIBE VIEW, DIRECTION, ETC. IF DISTRICT, GIVE BUILDING NAME & STREET		PHOTO NO
Detail of cast iron fronts, Hope Block and	Cheapside	5



	UNITED	STATES DEPARTMENT OF THE INTERIOR NATIONAL PARK SERVICE	FOR NPS USE ONLY
NA		L REGISTER OF HISTORIC PLACES PERTY PHOTOGRAPH FORM	DATE ENTERED
		SEE INSTRUCTIONS IN HOW TO COMPLETE NAT TYPE ALL ENTRIES ENCLOSE V	
2.7.1		Hope Block/Cheapside Historic District	
A	ND/OR COM	AON	
and the second se	LOCAT	ION ProvidenceVICINITY OF	Rhode county Providence STATE Island
·			
3 I		REFERENCE	DATE OF PHOTO March, 1975 Commission
E H	PHOTO CREDIT	REFERENCE Keith N. Morgan	· · · · ·
	PHOTO HOTO CREDIT REGATIVE FILE	DREFERENCE Keith N. Morgan Rhode Island Historical Preservation	· · · · ·


.

INT: 2983-75



Form	No. 10-301a
(Rev.	10-74)

NATIONAL REGISTER OF HISTORIC PLACES PROPERTY PHOTOGRAPH FORM



2

SEE INSTRUCTIONS IN HOW TO COMPLETE NATIONAL REGISTER FORMS TYPE ALL ENTRIES ENCLOSE WITH PHOTOGRAPH

ŋ	NAME
---	------

HISTORIC Hope Block/Cheapside Historic District

AND/OR COMMON

2	LOCATION				
	CITY. TOWN Providence	VICINITY OF	COUNTY Pro	ovidence	STATE R. I.
3	PHOTO CREDIT Keith N. Morg	an	DATE OF PH	March,	1975
	NEGATIVE FILED AT Rhode Island	Fistorical Preservatio	n Commission		5
4	IDENTIFICATION		-		
	DESCRIBE VIEW, DIRECTION, ETC. IF DIST	RICT, GIVE BUILDING NAME & STREET		. РН	OTO NO.

Hope Block, above street level



Form	No. 10-301a
(Rev.	10-74)

NATIONAL REGISTER OF HISTORIC PLACES PROPERTY PHOTOGRAPH FORM

FOR NPS	USE ONLY	148	-	1
der en				
RECEIVE	D C			
	Section 2			
DATE ENT	ERED			

SEE INSTRUCTIONS IN HOW TO COMPLETE NATIONAL REGISTER FORMS TYPE ALL ENTRIES -- IENCLOSE WITH PHOTOGRAPH

n	NAME

HISTORIC Hope Block/Cheapside Historic District

AND/OR	COMMON
--------	--------

2	LOCAT	ION		it.	5			Rhode	-
CITY. TOWN Providence		e	VICINITY OF		COUNTY Providence		STATE Island		
3	РНОТО	REFERE	NCE						
	PHOTO CREDIT	Keith N.	Morgan			DATE OF PHOTO	March,	1975	
	NEGATIVE FILE	BAT Rhode	Island	Historical	Preservation	Commission			

IDENTIFICATION

DESCRIBE VIEW, DIRECTION, ETC. IF DISTRICT, GIVE BUILDING NAME & STREET

Hope Block, Mansard roof detail

PHOTO NO



	ITU.	10-301
(Rev.	10-	74)

NATIONAL REGISTER OF HISTORIC PLACES PROPERTY MAP FORM

FOR NPS U	SE ON	ILY	2411	
RECEIVED				
	× 4.			sie
DATE ENTE	RED			

SEE INSTRUCTIONS IN HOW TO COMPLETE NATIONAL REGISTER FORMS TYPE ALL ENTRIES -- ENCLOSE WITH MAP

1	NAM	E

HISTORIC Hope Block/Cheapside Historic District

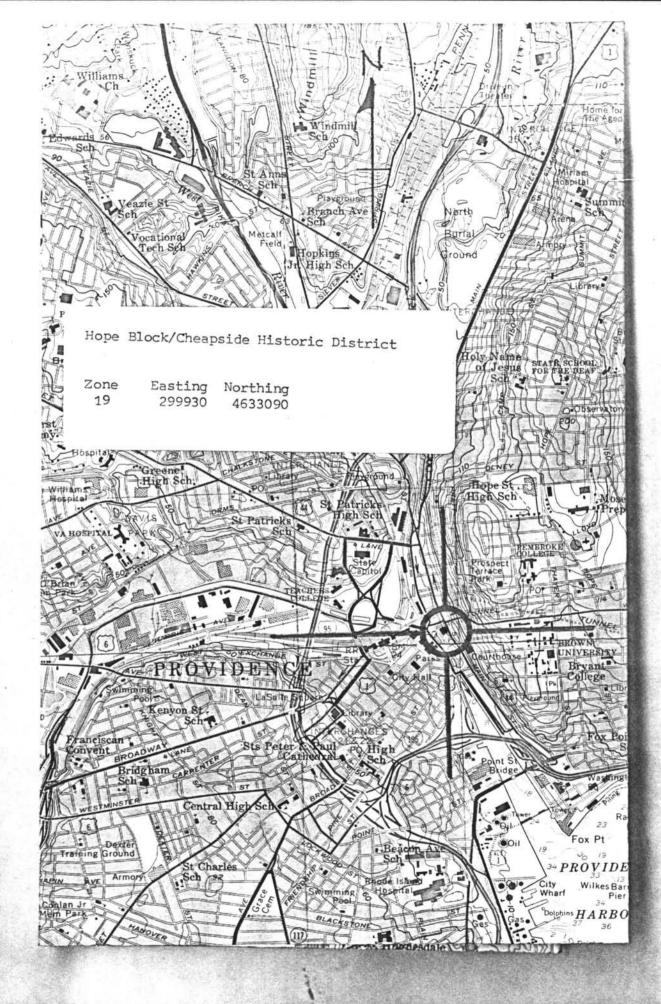
AND/OR COMMON

2	LOCATION CITY. TOWN Providence	VICINI	TY OF	C	COUNTY Providence	STATE	Rhode Island
3	MAP REFERENCE SOURCE U. S. Geological Survey						
	SCALE 1/2400	DATE	1957,	photorevi	sed 1970		
4	REQUIREMENTS						

1. PROPERTY BOUNDARIES

2. NORTH ARROW

3. UTM REFERENCES



(Rev. 10-74)

UNITED STATES DEPARTMENT OF THE INTERIOR NATIONAL PARK SERVICE

NATIONAL REGISTER OF HISTORIC PLACES PROPERTY MAP FORM

FOR NPS USE ONLY	and the grant of the
RECEIVED	
	and and a trace of the second
DATE ENTERED	

SEE INSTRUCTIONS IN HOW TO COMPLETE NATIONAL REGISTER FORMS TYPE ALL ENTRIES -- ENCLOSE WITH MAP



HISTORIC Hope Elock/Cheapside Historic District

AND/OR COMMON

2	LOCATION CITY. TOWN Providence	VICINITY OF		COUNTY Providence		STATE	Rhode Island		
3 MAP REFERENCE SOURCE U. S. Geological Survey							•		
	SCALE 1/2400	DATE	1957,	photore	vised 19	70			
4.	REQUIREMENTS TO BE INCLUDED ON ALL MAPS 1. PROPERTY BOUNDARIES 2. NORTH ARROW 3. UTM REFERENCES	L				240	ġ.		